

# **RADD IN SIAK DISTRICT – RIAU PROVINCE**

## **RADD IN SIAK DISTRICT – RIAU PROVINCE**















A coalition of ten major palm oil producers and buyers

The priority jurisdicti on identifie d based on sourcing

Engageme
nt with
local
governme
nt actor —
district
Plantation
Agency

Training and deploying "extension workers" for verifying alerts

areas



## **RADD IN SIAK DISTRICT – RIAU PROVINCE**











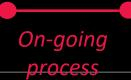




Training and deploying "extension workers" for verifying alerts

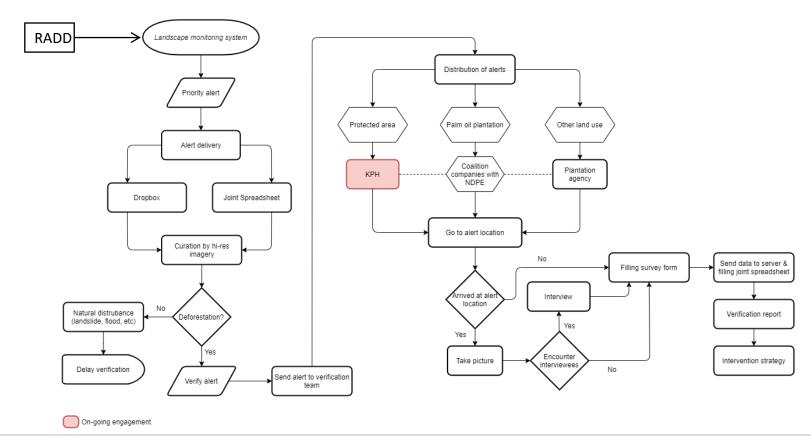
Operation al verificatio n activity and data collection Analysis and reporting of findings

Develop and agree on a response protocol





## SIAK VERIFICATION PROTOCOL



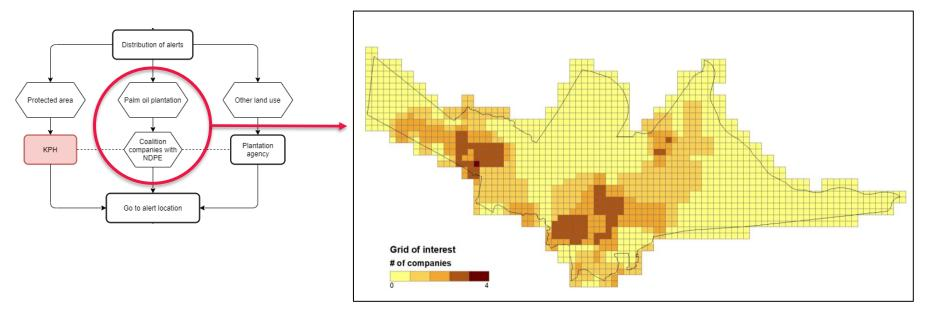


#### SIAK VERIFICATION PROTOCOL – RADD COALITION PART

We create grid system for buyer companies that responsible to follow up on alerts in their supplier areas and report back to group.

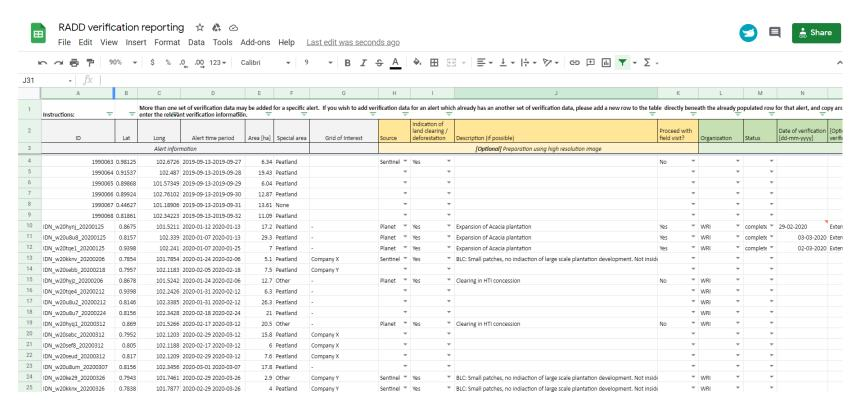
Grid cells for companies to indicate their approximate "areas of responsibility"

Alerts are tagged to a grid cell and "responsible" companies are flagged in shared verification spreadsheet





#### SIAK VERIFICATION PROTOCOL – RADD COALITION PART



Example of joint verification spreadsheet for alert delivery and verification result



# RADD IN ACEH TAMIANG & ACEH TIMUR – ACEH PROVINCE

## RADD IN ACEH TAMIANG & ACEH TIMUR – ACEH PROVINCE















RADD consortiu m identified next priority areas Tag along
with
existing
initiative
led by
Govt and
local CSO

Training and capacity building for deforestat ion monitorin

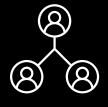
Develop and agree on a verificatio n and response protocol



# RADD IN ACEH TAMIANG & ACEH TIMUR – ACEH PROVINCE















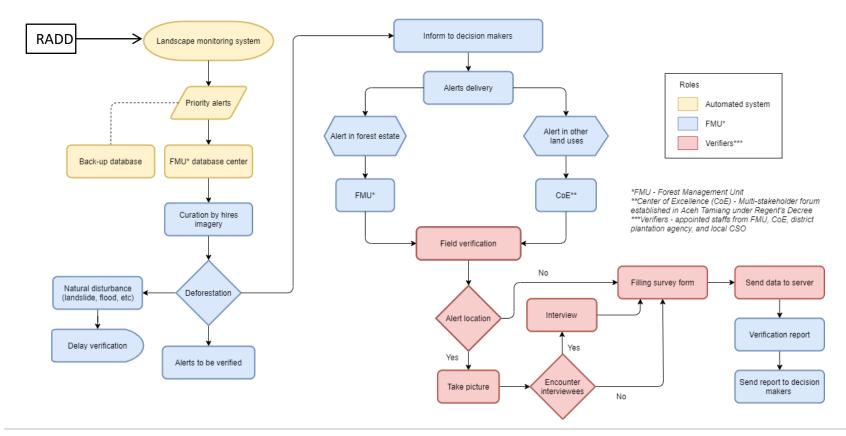
Develop and agree on a verificatio n and response protocol regional monitoring team/working group

Operation al verificatio n activity and data collection

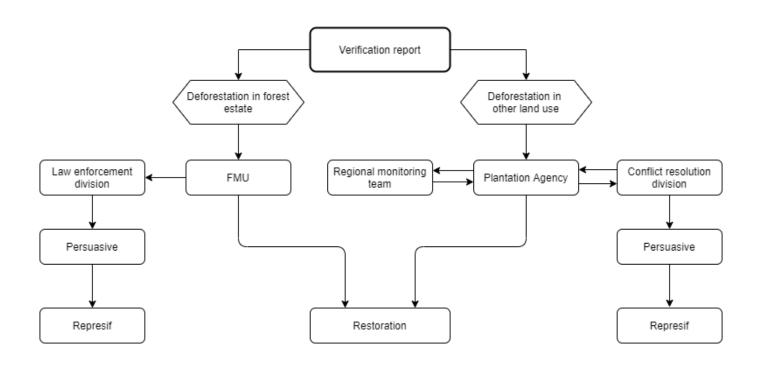
Analysis and reporting of findings

On-going process

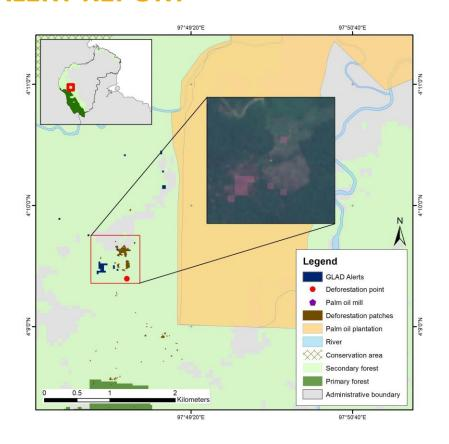
## **ACEH TAMIANG & TIMUR VERIFICATION PROTOCOL**



## **ACEH TAMIANG & TIMUR RESPONSE SCENARIO**



#### **ALERT REPORT**



# PRIORITY AREA #1 ACEH TAMIANG

Land clearing indication: 3 ha

☐ Conservation area ☐ Peatland

oximes Primary forest oximes Secondary forest

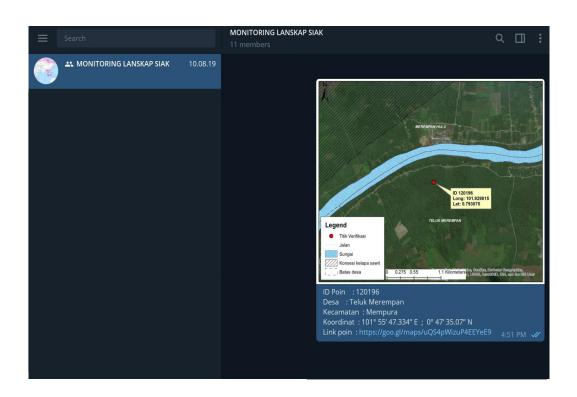
The area is located in Desa Kaloy, Kecamatan Tamiang Hulu. It is approximately 1 km from PT Mestika Prima Lestari Indah concession and 13 km from PTPN I – P Tiga mill.

Land clearing in this area first detected by RADD system in December 2019, and the clearing has been happening since then up to early May.

Observing from high resolution satellite imagery, the clearing shows irregular pattern, which indicates smallholder activity.



#### FIELD VERIFICATION: I. DELIVERING ALERT



#### **Verification team chat group:**

- Coordinate and alert distribution
- 2. Receiving location map of alert
- 3. Sending *geo-tagging* images

## FIELD VERIFICATION: II. GO TO ALERT LOCATION







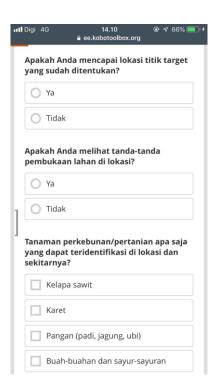




## FIELD VERIFICATION: III. REPORTING



Take picture of land clearing and send it to chat group



Fill survey form through data collection application

in smartphone



#### **VERIFICATION REPORT**





